Countries and Flags of Europe Made by Liesl ©homeschoolden.com



Images courtesy of Wikimedia Commons

These maps are available to print in portrait (pages 2-4) or landscape (pages 7-9).

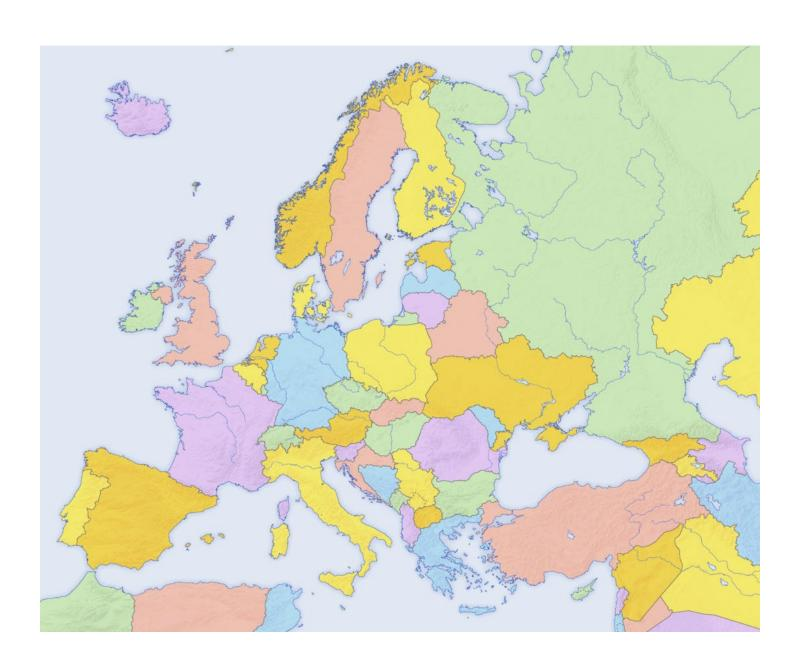
Feel free to make as many copies as you need for your kids or the students in your classroom.

This file may not be uploaded to any file sharing website.

Countries of Europe



Countries of Europe




Countries of Europe



We used the maps and flags to make a pin map of Europe. I would have the kids place 8 or 10 country flags each day as we learned and reviewed the countries of Europe.

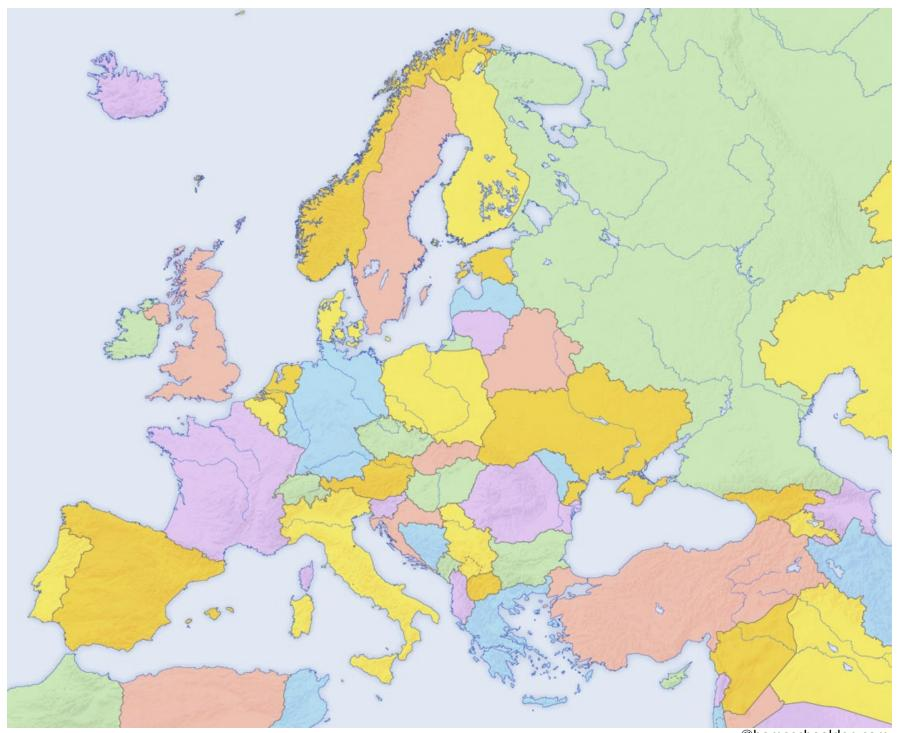
We made our pin map by laminating the map or Europe. I stacked it on top of several foam sheets with a thick piece of cardboard at the bottom of the stack. I used clear packing tape to keep the pin map firmly together.













You may be interested in our **new <u>50-page Geography of Europe Packet</u>** which covers the countries & capitals of Europe. I also made my kids new flags of Europe worksheets.


Geography of Europe




You might also be interested in some of our other history packets: https://homeschoolden.com/history-units/













1 服

Feudalism

and the Middle Ages

homeschoolden.com

Will you survive life as a medieval

